


3.4 Screen grab of camera location in 3DS Max software



3.7 Screen grab of model matched to photograph



3.5 Screen grab of calculated horizon line



3.8 Final camera matched photomontage



3.6 Screen grab of camera matching to survey data

View P9 - Balmore Park, looking south

3.1 Ordinance survey co-ordinates				
Point Ref	Eastings	Northings	AOD height	
5701	471440.866	175342.5	62.425	
5702	471441.386	175318.099	60.752	
5703	471446.085	175258.498	57.912	
5704	471461.321	175293.491	62.413	
5705	471319.939	175094.413	49.137	
5706	471326.14	175091.031	50.436	
5707	471346.452	175269.197	47.637	
5708	471318.914	174947.864	47.158	
5709	471413.565	174773.466	49.672	
5710	471348.761	174965.775	50.134	
5711	471348.618	174805.254	53.055	
5712	471299.84	174994.422	55.17	
5713	471208.97	175015.589	59.869	
5714	471277.328	174663.209	49.649	
5715	471400.536	174951.329	44.492	





01.2 OS survey points marked on photograph

01.3 View P9 camera location


Eastings 471416.014m

Northings 175374.154m

AOD height 60.902m

Distance to centre of site 1278m

Bearing from North 177°



3.4 Screen grab of camera location in 3DS Max software



3.7 Screen grab of model matched to photograph



3.5 Screen grab of calculated horizon line



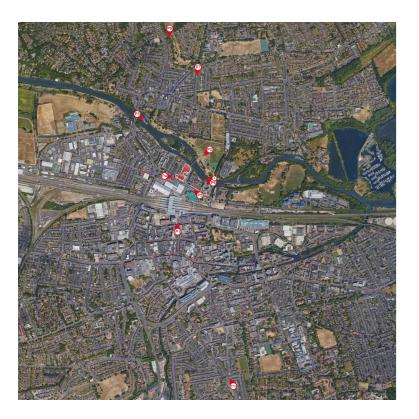
3.8 Final camera matched photomontage



3.6 Screen grab of camera matching to survey data

View P10 - Junction of Mount Pleasant and Southampton Street, looking north-west

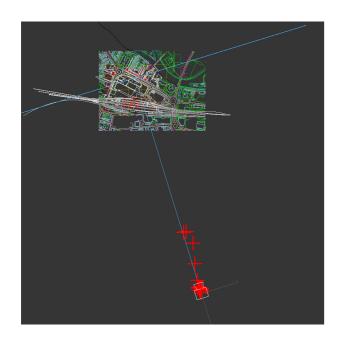
3.1 Ordinance survey co-ordinates				
Point Ref	Eastings	Northings	AOD height	
6201	471946.457	172443.883	71.506	
6202	471944.157	172442.012	66.234	
6203	471956.728	172425.421	62.777	
6204	471948.024	172445.426	63.586	
6205	471954.056	172442.554	66.537	
6206	471969.896	172406.543	63.858	
6207	471965.853	172426.419	62.842	
6208	471852.047	172887.995	61.814	
6209	471831.804	172882.118	63.562	
6210	471920.393	172634.647	56.767	
6211	471905.129	172795.854	60.775	
6212	471965.652	172443.156	63.762	
6213	471938.559	172506.424	62.742	
6214	471969.873	172424.329	62.525	
6215	471973.546	172443.811	67.250	
6216	471971.862	172435.560	62.373	
6217	471952.008	172455.475	61.972	
6218	471969.697	172443.339	64.713	





01.2 OS survey points marked on photograph

01.3 View P10 camera location



3.4 Screen grab of camera location in 3DS Max software



3.7 Screen grab of model matched to photograph



3.5 Screen grab of calculated horizon line



3.8 Final camera matched photomontage



3.6 Screen grab of camera matching to survey data



Realm Communications

The Workshop, Old Barn Cottage, Down Lane Compton, Guildford GU3 1DQ

t +44 (0)1483 813888

w wearerealm.co.uk